

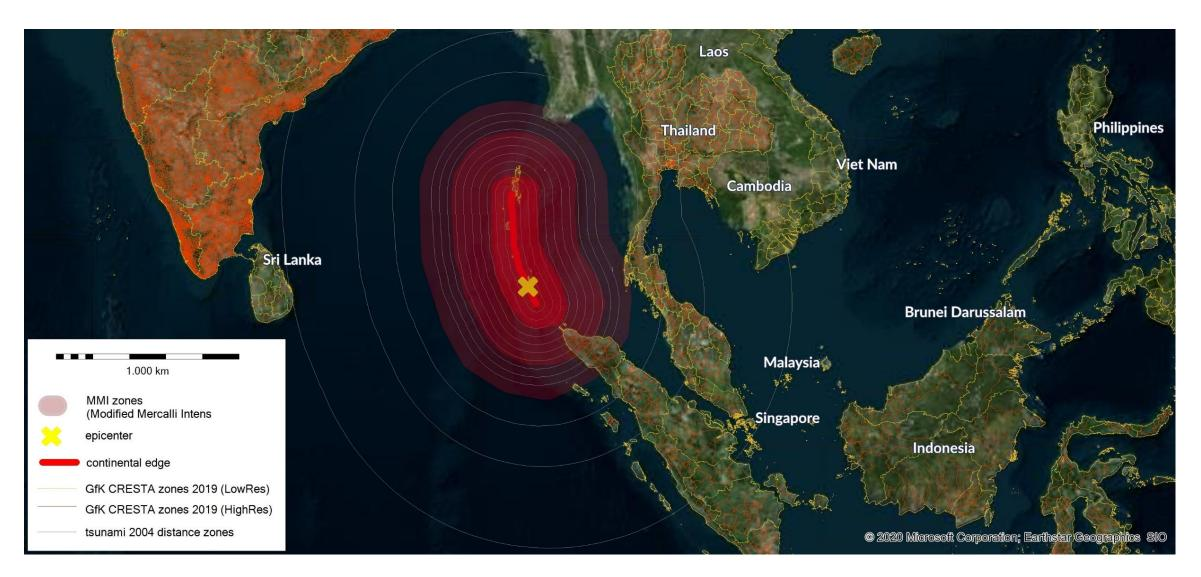
# CRESTA zones

boundary and market data



# Get insights from natural catastrophes with GfK boundary data





### What are CRESTA zones?







Boundary data for analyzing, aggregating and exchanging risk-related insights.



#### **TARGET GROUPS**

insurers, reinsurers, modelers, regulators and other industry professionals.



# **GfK AS OFFICIAL PARTNER**

Created in collaboration with PERILS CRESTA AG.



#### **GLOBAL COVERAGE**

Link your data to zones in 137 countries. Look up zones for your markets using: map viewer.



Communicate

standard



# "HighRes" or "LowRes" CRESTA zones?



# Two resolutions support a broad range of insurance applications:

- analyze exposures
- model catastrophes
- underwrite policies
- adjust premiums
- track loss volumesSolvency II regulations

# HighRes

Resolution corresponds to detailed postcodes or municipalities > 242,172 units worldwide

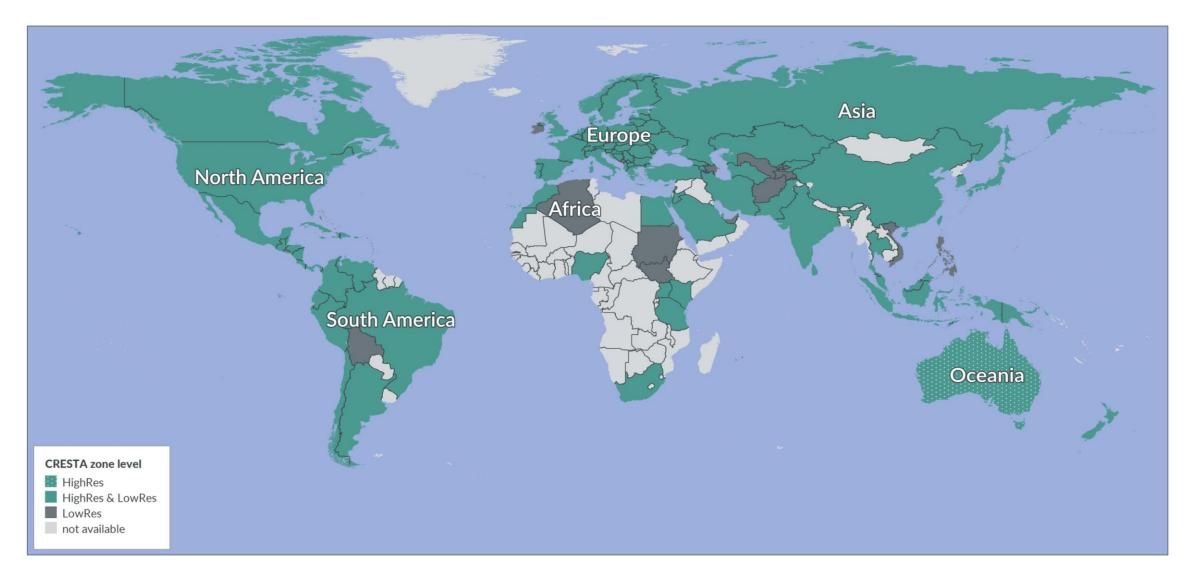
# LowRes

Resolution corresponds to two-digit postcodes or admin. levels > 4,801 units

## **CRESTA** zones for all key insurance markets

Select from two resolutions depending on your needs





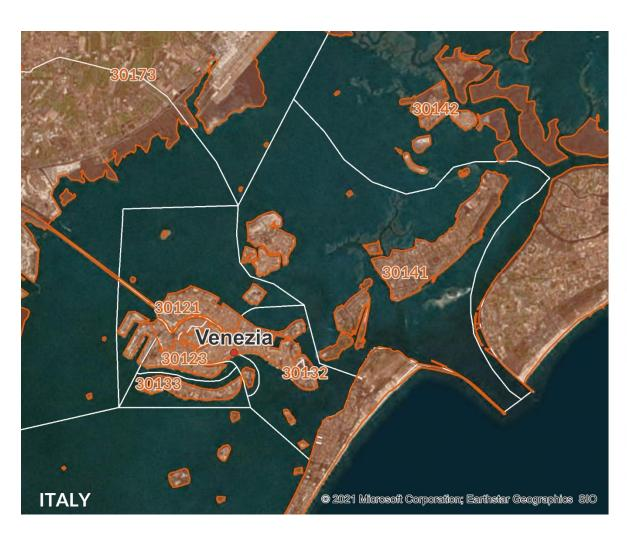
"As a globally adopted standard for the exchange of insurance data, CRESTA zones play a critical role in both assessing risk and communicating insights. GfK's proven cartographic expertise and high-quality geodata ensure that this important product meets the evolving demands of the insurance industry."

Dr. Luzi Hitz, CEO of PERILS



# Benefit from precise boundaries in coastal, asset-heavy regions







## Frequent map updates



Change of coastline due to volcanic eruption on the canary island La Palma



### **Enrich CRESTA zones with GfK market data**



Analyze with greater flexibility by incorporating additional regional levels, such as GfK postcode boundaries. Incorporate market data, such as information on demographics and disposable income.

### Available data for insurance applications

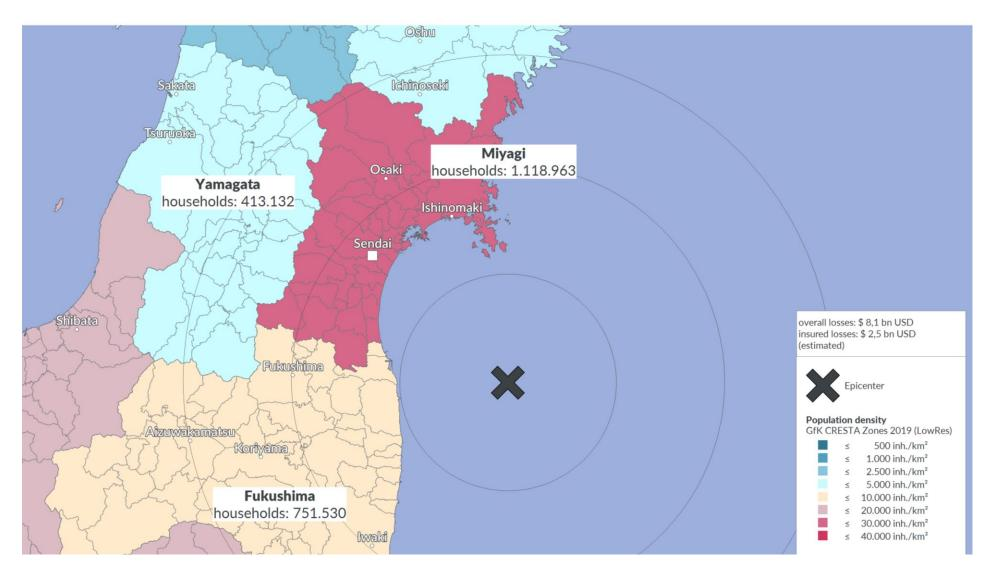
- Demographic data
   Use population data to enhance your risk and loss estimates in all your markets.
- Purchasing power data for selected countries
   Use data on disposable income for more insights when assessing probable loss volumes, setting premiums, and identifying regions for new business.



## Aggregate loss types & volumes in heavily populated areas -

Fukushima earthquake 2022









- 1 Flexible aggregations options
- 2 Coverage
- 3 Up-to-date
- 4 High-quality standard
- 5 Compatible with other GfK Geodata

### **Contact me for more information**

For more information, visit <a href="https://www.gfk-geomarketing.de/cresta">www.gfk-geomarketing.de/cresta</a>.





GERMANY

#### Julia Kloé Senior Sales Consultant, Reinsurance Geomarketing, GfK

+49 911 3952621